

Central Area Assessment

APPENDIX

Undertaken by local people

2016



CONTENTS

Chapter	Title	Page
Background		
1	INTRODUCTION	4
Sectors Considered: Within the Conservation Area		5
2	DUNMOW ROAD	6
3	BARDFIELD ROAD	7
4	MILL END	8
5	ORANGE STREET	9
6	PARK STREET	10
7	WEAVERHEAD LANE FROM MARGARET STREET TO COPTHALL LANE	12
8	TOWN STREET	14
9	THE TANYARD	16
10	WATLING STREET FROM TOWN STREET TO BELL LANE	17
11	WATLING STREET FROM BELL LANE TO THE BULLRING	18
12	STONEY LANE	19
13	FISHMARKET STREET	20
14	MILL ROW	21
15	MARGARET STREET FROM NEWBIGGEN STREET TO BELL LANE	22
16	VICARAGE LANE	23
17	BOLFORD STREET	24
18	NEWBIGGEN STREET WITHIN THE CONSERVATION AREA	25
Sectors Considered: Beyond the Conservation Area		27
19	BARDFIELD ROAD, MAGDALENE GREEN AND BARNARD'S FIELD	28
20	COPTHALL LANE	31
21	WEAVERHEAD LANE / GUELPH'S LANE OUTSIDE THE CONSERVATION AREA	32
22	WEDOW ROAD AND WEDOW CLOSE	33
23	MARGARET STREET FROM BELL LANE TO WEAVERHEAD LANE	34
24	BELLROPE MEADOW	35
25	THATCHER'S GRANGE	36
Acknowledgements		38

INTRODUCTION

This appendix supplements the document "Central Area Assessment: A Comprehensive Review of Thaxted's Built Environment", produced as part of Thaxted's Neighbourhood-Plan-making mission. On the following pages readers will find photographs that are illustrative of the sectors of the built environment considered in that document.

A street by street review Within the Conservation Area

DUNMOW ROAD



Above: Totmans Farm



Above: Totmans Farm B&B

Above: west side



6

BARDFIELD ROAD







Above: Claypitts Farmhouse

MILL END



ORANGE STREET



Above: North East corner

Above: Looking South



Above: New development – preserved view corridor

Above: St. Clement's



Above: The organ works and view

Above: The Maypole

PARK STREET





WEAVERHEAD LANE FROM MARGARET STREET TO COPTHALL LANE





Left: Brooklyns



Left: Lowe's Yard



Left: Cooper's Place

TOWN STREET





THE TANYARD



Left: Orange Street corner



Left: Orange Street Corner




Left: Junction with Town Street

WATLING STREET FROM TOWN STREET TO BELL LANE

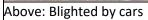


WATLING STREET FROM BELL LANE TO THE BULLRING



STONEY LANE



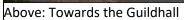




Above: Former merchants' houses

FISHMARKET STREET







Above: View through to the church

MILL ROW



Above: East side



Above: A picturesque corner

MARGARET STREET FROM NEWBIGGEN STREET TO BELL LANE



Above: South side



Above: Junction with Bell Lane

Above: North side, west end

VICARAGE LANE



BOLFORD STREET



Above: Looking towards Debden



Above: Bolford Street Hall

NEWBIGGEN STREET WITHIN THE CONSERVATION AREA





Above: A cluttered pavement

Above: A cluttered pavement



Above: Thin pedestrians only?

Above: Not very wheelchair friendly!



Above and above right: The prettiest street in England? ... If you could see it!


A street by street review Beyond the Conservation Area

BARDFIELD ROAD, MAGDALENE GREEN AND BARNARD'S FIELD











[N.B. For a shot of Barnard's Field (taken from Copthall Lane) see Copthall Lane.]

COPTHALL LANE



WEAVERHEAD LANE / GUELPH'S LANE OUTSIDE THE CONSERVATION AREA



WEDOW ROAD AND WEDOW CLOSE



MARGARET STREET FROM BELL LANE TO WEAVERHEAD LANE



Above: The church hall



Above: The surgery Above: The car park

BELLROPE MEADOW



All photographs: Typical Bellrope Meadow housing







THATCHER'S GRANGE







Acknowledgements

ACKNOWLEDGEMENTS

This work was undertaken by residents of Thaxted. With particular thanks to our assessors Petrina Mawer, Tom Wilson, Suzanne Compagnoni, Ray Knight, Maggie Catterall, Angela Clarson, Gill Heath, Brian Phillips, Richard Till and Richard Haynes.

Document formatted and published by Daniel Bacon.

Photograph Credits

All photographs illustrating the character areas in this appendix were taken by the assessors.

Front and back cover photographs used with permission from Tom Wilson.

